S1 – Territorial Zoning of Owners and Buyers Estimates

Figure S1-1 – Owners estimates

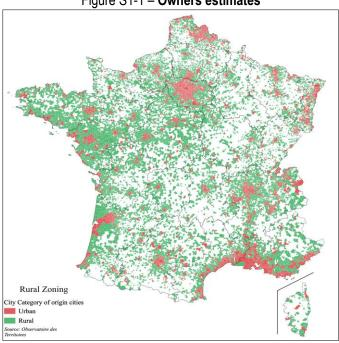
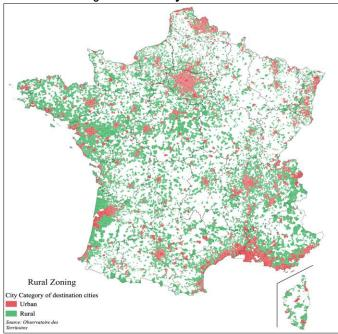
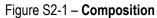


Figure S1-2 – **Buyers estimates**



S2 - Catchment areas



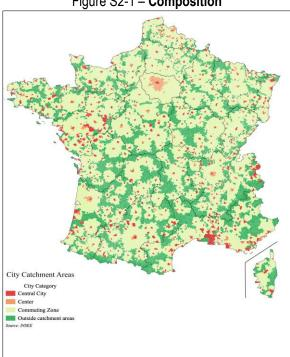


Figure S2-2 – Population

